Historical Significance of Bushaway Road: Findings & Recommendations



Bushaway Railroad Bridge, 1915



Horse & buggy entering Bushaway, 1915

Sept. 10, 2008 Presentation to Task Force for Reconstruction of Hwy 101

Historical Significance & Bushaway Outline

- Intangible impacts overview (scenic, historic, cultural)
- Historical Findings
 - Irene Stemmer's summary of early history
 - Revelations from County maps
 - Photographs of historic houses
 - View from professional historians, Bob Frame, Mead & Hunt
- Threat of current County proposal
- Reconstruction can be viewed as opportunity to revisit history
- Recommendations for Bushaway reconstruction
- Recommendations for Bushaway Sesquicentennial (150 yrs)
- Overall recommendation on Bushaway: be proud, don't plunder

Intangible impacts of reconstruction alternatives

Scenic features

Bushaway is known as the most beautiful road in Wayzata Beauty of the heavily treed roadway Quality of estate gates, fences, walls, homes



More Intangible impacts of reconstruction alternatives

• Historical features

Road

Residences

Historic District

Cultural features

Bushaway as a neighborhood or community should be encouraged Relatives of Bushaway pioneers should be encouraged to remain in area

Brief summary of Irene Stemmer's report

- Native American Trails
- Trappers (cabin remains at 324 Bushaway)
- Early landowning pioneers
 - Shaver
 - Carpenter
- Later large, notable farms
 - Dodge
 - Decker

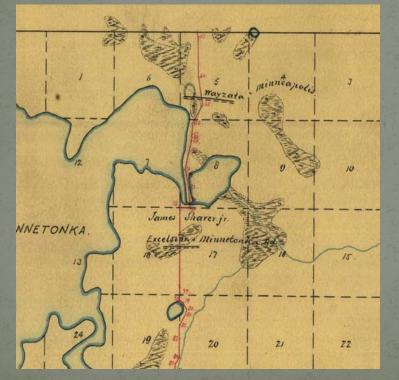
Early lakeside estates

- Field, Sweatt, Brooks, Piper, etc.
- Origins and significance of the road
 - Bushaway, the hub (with railroad depot) on the Dayton to Shakopee (Miss. River to Minn. River)

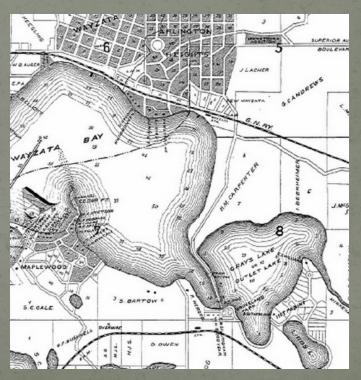
Irene's preliminary draft report can be found under "historical subgroup" in the Bushaway website: http://bushaway.wetpaint.com

Revelations from early County maps

 Bushaway Rd (part of road from Dayton to Shakopee) was one of the first, if not the first road, road surveyed under the Minnesota State Legislature <u>exactly 150 years ago.</u>



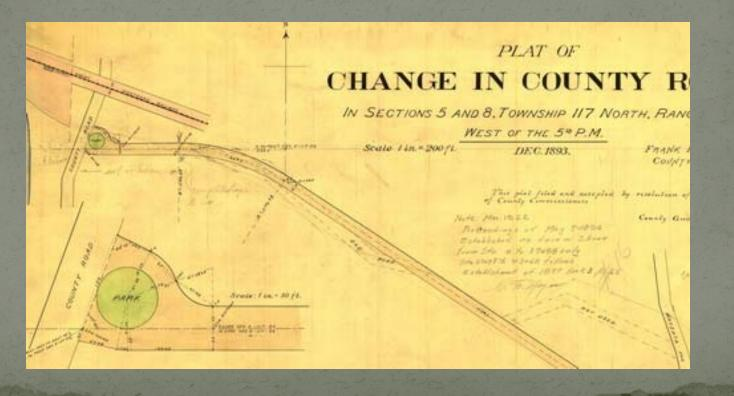
1858, First road survey (Shaver's era)



1896 Survey map (Carpenter's era)

Revelations from early County maps

Discovery of 92 ft circular City Park at McGinty's dead-end at Bushaway, from 1893 County Rd Map. Note new angle and location of railroad crossing.



Photographs: Historic House
 1919 View of wall and bridge from Brooks estate during construction & house in 2008 (Stielow residence)





Photographs: Historical Houses

1918 Brooks Carriage house & house today on Stielow's
House could be threatened by planned roadway shoulder
Note traditional hand-placed rock walls on both sides of the old driveway





Photographs

Brooks caretakers house 1925 & now 620 Bushaway (Morris')





Photographs

1918 Brooks servants house & house today on 581Bushaway property (Mast's)It is scheduled for demolition next month.





Historically designated house built by Piper in 1926:
Zita Hawley residence, 555 Bushaway
Perfect example of "lake cottage" architecture



Photographs of houses with historical interest:
House built in 1910 by H. C. Piper
Residence of Gregg Anderson at 421 Bushaway



- Photographs of houses with historical interest: *Eide House built about 1930*
 - 321 Bushaway



Photographs

Field estate; third house built by Fields, in 1937;

Now Westlund residence at 324 Bushaway

Half of front yard to be lost by possible roundabout





Adjacent to house is this trappers cabin dating back to the 1700s.

- Photographs of houses with historical interest:
 Yasmineh House built in 1928
 - 271 Bushaway at corner with La Salle



Photographs of houses with historical interest:
Residence of Zev & Kristina Oman at 250 Bushaway
House built in 1952 by Hill Family (of Janney, Semple & Hill)
House is attached to original 1912 Decker estate service house, Purcell & Elmslie, architects (on right)



Photographs of houses with historical interest:
Residence of Jon Salveson at 218 Bushaway
House built to resemble old Dodge house of early 1900s



Photographs of houses with historical interest:
Residence of Robert Keith at 100 Bushaway
House built in 1936 or before on old Dodge farm



• Additional Bushaway houses over 50 years old and potentially eligible for historical recognition:

- 121 Bushaway, built in 1935
- 217 Bushaway, built in 1946
- 433 Bushaway, built in 1930 (Nash/Berman house)
- 623 Bushaway, built in 1915 (Piper/Pflaum house)
 - Pflaum house is another good example of historic "lake cottage" architecture.

• Locust Hills Estate horse barn (1940) and equipment building at 500 Bushaway are preserved and already determined to be eligible for National Register



Recent History of Attempts to Reconstruction Bushaway:

In the early 1980s, MN/DOT developed plans for a new causeway through lower Wayzata Bay, and another to fill 2-4 acres of Gray's Bay for park parking. The Wayzata City Council negotiated a plan for a much smaller amount of fill, and no change to the causeway.

In the early 1980s, MN/DOT also developed several alternative plans for radically rebuilding the railroad bridge and the intersection of Bushaway with McGinty, including tunneling McGinty under Bushaway. The City Council accepted the plan for a "Bushaway BeBo," a tunnel underneath the tracks. The railroad opposed all these plans. The State threw up its hands and gave the road to the County.

If history didn't repeat itself, this would be a really funny story.

- Methods of report by Bob Frame, Mead & Hunt
 - Using 3 main eligibility criteria of the National Registry
 - Association with <u>events/activities</u> contributing to historical trends
 - Association with historically important <u>people</u>
 - Representative of distinctive period, type of construction, artistic character, or <u>architecture</u>

Preliminary evaluation of the extent to which Bushaway might meet these criteria as

- A road corridor
- Residential properties
- Historic district

Conclusions of report by Bob Frame, Mead & Hunt

	I which is not write the standard and		March - The state of the state
BUSHAWAY	Events/Activities	People	Architecture
Road	Very significant role played in State transportation system and in facilitating the development around Lake Minnetonka		Because alignment of road changed in late 1800s, it probably does not have original elements. (Few roads qualify because roadway materials change.)
Houses/ Properties	Many associated with important lakefront residential development trends. Several associated with farm development		Architecture representative of Period Revival and high- style architectural styles used in lakeshore cottages and estates.
District	Several properties played significant role in agriculture and lakeside estates may have shaped residential development trends.	Area associated with Henry Carpenter, who platted much of the land.	Significance architecture as a collection of lakeshore estates.

Conclusions of report by Bob Frame, Mead & Hunt

BUSHAWAY	Overall Conclusions
Road	Very significant role played in early State transportation, but not likely to be meet eligibility criteria.
Houses/ Properties	A number of residences almost certainly would meet eligibility standards of National Register if additional historical work done.
District	District played significant role in lake related development and important estates remain. Might well meet eligibility for National Register if additional historical work done.

Threat of the current County proposal


Loss of historic gates and fences All would go under the

Proposed County plan



Field/Westlund fence



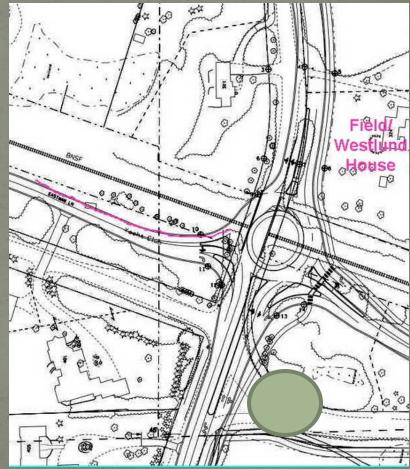


Brooks/Stielow gate

Threat of the current County proposal

 Loss of potential for railroad bridge reconstruction with historic character
 Loss of historic character of roadway and neighborhood





Threat of the current County proposal

• Loss of thousands of trees with scenic and environmental importance





Greg Brown, URS standing under one of the Locust Hills Willow trees his plan would remove

Reconstruction could be viewed as opportunity to restore historical richness of railroad bridge as well as Bushaway roadway

- Bridge redesign
- Encouraging residents
 - to preserve historic buildings
 - build fences and gates with historic hand-placed stone wall designs
- Addition of a walkway (shoulder or narrow trail) so that
 - Bushaway residents can visit neighbors
 - Wayzata residents can enjoy Bushaway's beauty
- Placing utilities underground so that trees are not damaged for power lines

Taking these steps plus getting historical recognition for Bushaway would implement Wayzata Comprehensive Plan *To preserve environments, and To strengthen community*

Recommendations for Bushaway reconstruction

- See Bushaway Neighborhood Vision Statement
- It is critical to retain 2-lane, traditional roadway <u>without</u>
 - ^{3rd} lane
 - 8" high concrete curbing
 - 8 ft shoulders
 - 10 ft boulevards
 - 8 ft asphalt trail (alternative walkway feasible)
- Intersection should be retained in present location
- If necessary, the railroad bridge should be reconstructed in current location but with historic character and minuscule intrusion on local properties.
 - Raising the bridge (3 ft as proposed) should be avoided, if at all possible, because of the high retaining walls needed to support the entrances.

A temporary moratorium (by City Council) against cutting down trees adjacent to Bushaway is needed because during periods of reconstruction planning, trees may be cut down without proper authorization.

Final Recommendation to Wayzata: A Bushaway Sesquicentennial

- This is the 150th year (Sesquicentennial) of Bushaway as a road officially designated by the 1st State Legislature.
- The State is also celebrating Minnesota's 150th birthday.
- It is not too late to gain a lot of publicity and interest in Wayzata by celebrating the Sesquicentennial of Wayzata's road, Bushaway.
- The City should work with the Wayzata Historical Society and the Bushaway Community in this effort.
 After December it will be too late.

We Recommend on Bushaway: Be Pround, Don't Plunder

BUSHAWAY	Overall Recommendations
Road	Minimize the scenic, historical, cultural, and environment damage possible from radical reconstruction
Houses/ Properties	Encourage and assist residents: To apply for National Register status. To preserve historic & environmental features
District	Encourage City of Wayzata To insist on minimal changes to historic road To start process of National Register application To celebrate Bushaway's 150 th birthday